



WHAT IS A CHARRETTE?

MAPLEWOOD

COMMUNITY PLAN



PROJECT PROCESS

PHASE 1

OPPORTUNITIES
PRINCIPLES &
BIG IDEAS

PHASE 2

CONCEPT OPTION(S) DEVELOPMENT

PHASE 3

POLICY & PLAN DEVELOPMENT

FEB - JUNE 2016

PURPOSE >

PROCESS >

Establish direction for design concept

ENGAGEMENT OPPORTUNITIES >

- ► Community Workshop
- ► Stakeholder Consultation
- ▶ Questionnaire

JULY - DEC 2016

Develop concept option(s) based on the direction set in Phase 1

- **▶** Design Charrette
- ► Public Open House
- ▶ Online Questionnaire

JAN – APR 2016

Refine preferred concept based on review of feedback from Phase 2

- ► Public Open House
- ▶ Online Questionnaire






PHASE 1: WORK COMPLETED

- Background Review
- Community Workshop (April 20, 2016)
- Stakeholder Workshops & Phone Interviews (May June)
- Technical Studies (completed, available for reference)
- Technical Team Meeting (August) to review findings





WHAT WE HEARD...







TRANSPORTATION

HOUSING & LAND USE

SHOPS & COMMUNITY SERVICES

BUSINESS, INDUSTRY & CIVIC USES

SUSTAINABILITY

LAND USE & ENVIRONMENT

PARKS & RECREATION

URBAN DESIGN & PUBLIC REALM





WHAT WE HEARD...




VISION FOR MAPLEWOOD

- Complete and balanced community
- Local jobs, for those living in the community, especially jobs for local young people
- A **high environmental standard** and high aesthetic standards
- Reflect the community's outstanding natural environment
- Variety of housing for all ages and incomes and family circumstances
- Walkable Maplewood village centre, convenient for transit, extensive system of trails connecting community and nearby destinations









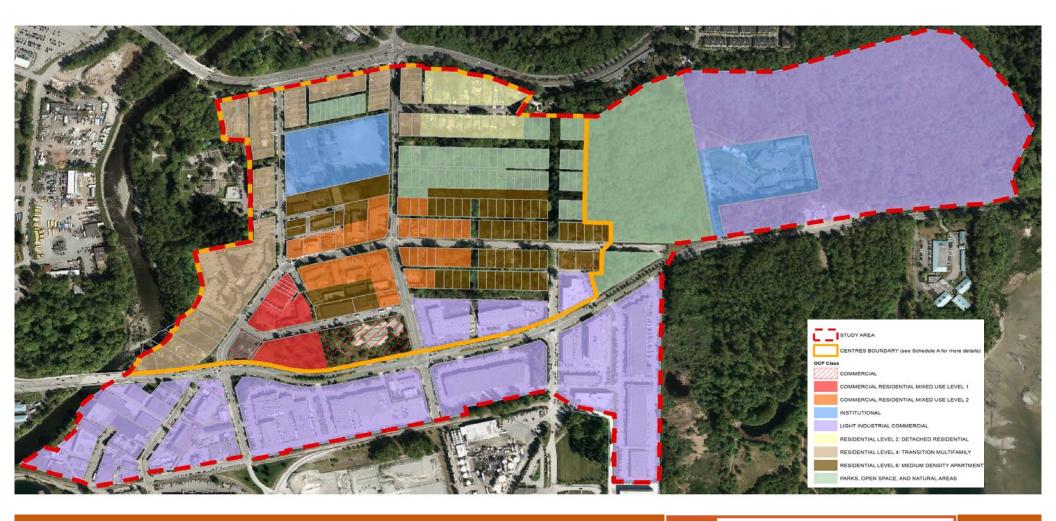
HISTORY - 1953





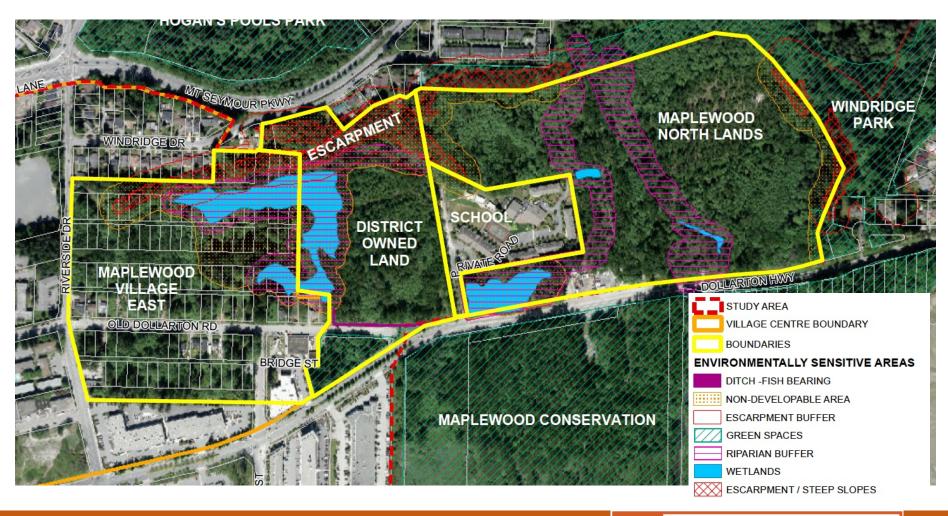
ANALYSIS & INVENTORY

MAPLEWOOD
COMMUNITY PLAN



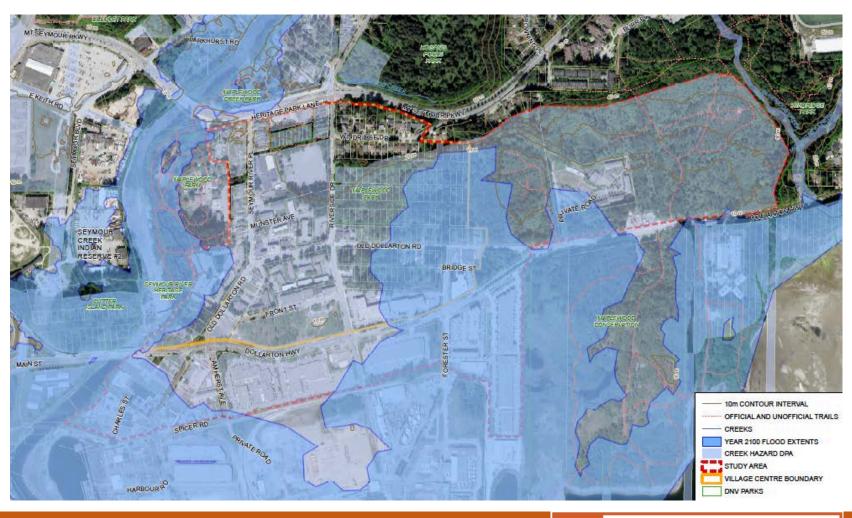
OCP - LAND USE





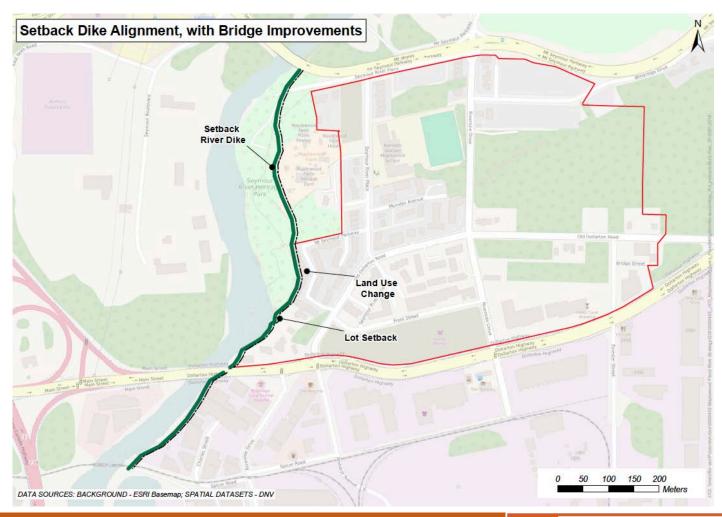
ENVIRONMENT





FLOOD RISK (2100)





FLOOD RISK – SET BACK





HAZARD RISK











TRANSPORTATION

HOUSING & LAND USE

SHOPS & COMMUNITY SERVICES

BUSINESS, INDUSTRY & CIVIC USES

SUSTAINABILITY

LAND USE & ENVIRONMENT

PARKS & RECREATION

URBAN DESIGN & PUBLIC REALM

BALANCING OBJECTIVES





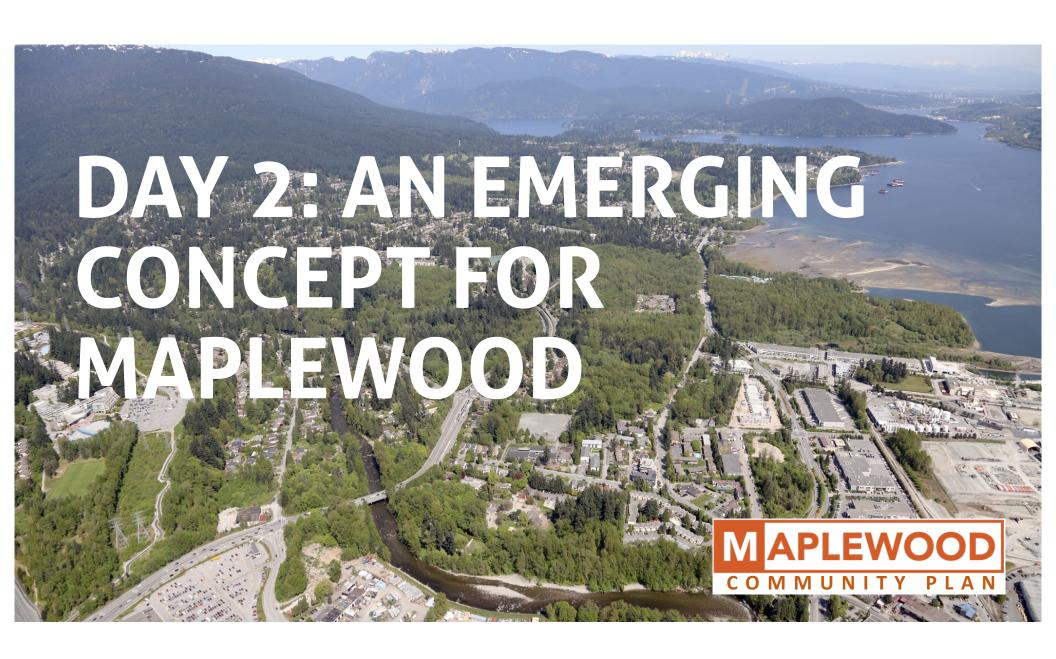


DAY 1 RESULTS











OVERALL CONCEPT PLAN











VILLAGE CENTRE









VILLAGE CENTRE

MAPLEWOOD
COMMUNITY PLAN

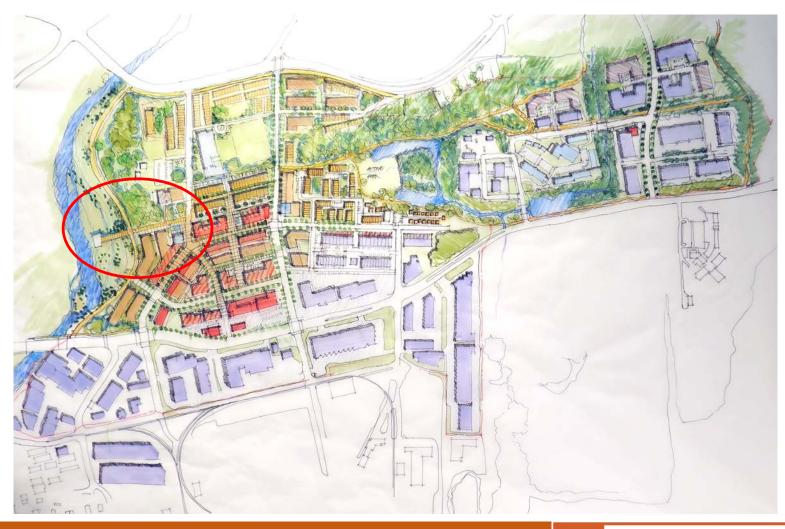






PLACES TO SIT AND MEET

M APLEWOOD
COMMUNITY PLAN



CONNECT TO THE RIVER

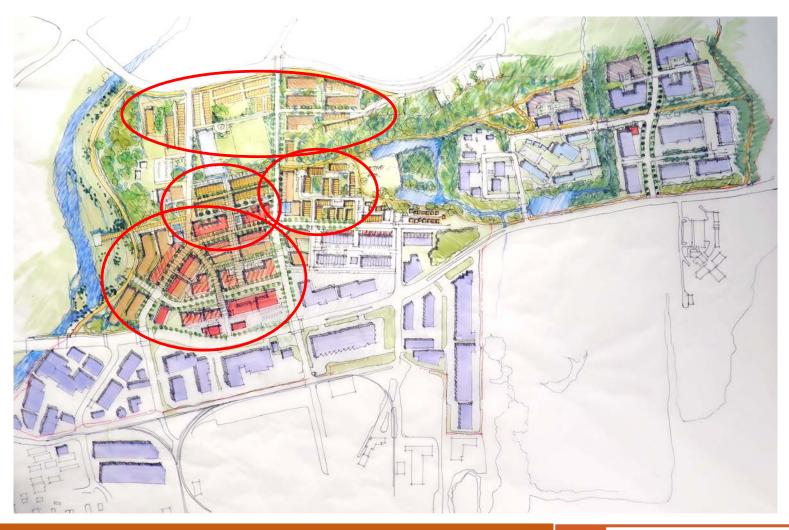






CONNECT TO THE RIVER





HOUSING











HOUSING - TOWNHOUSES







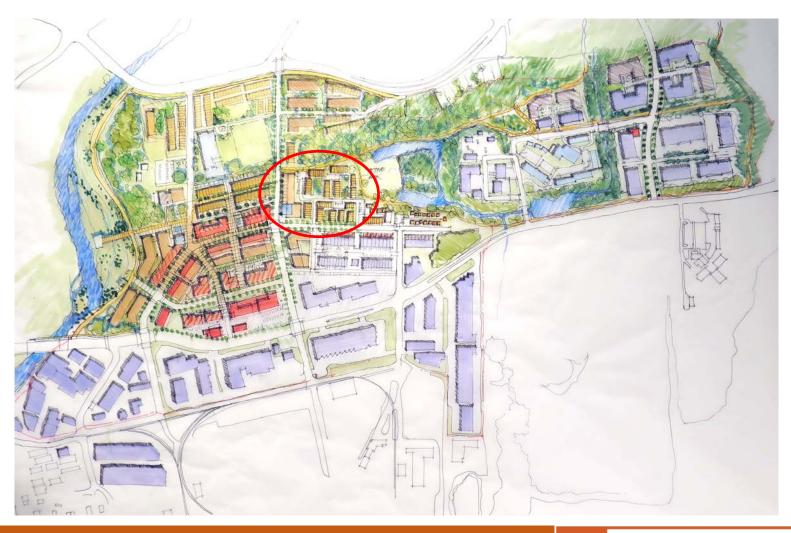




HIGHER DENSITY HOUSING

MAPLEWOOD

COMMUNITY PLAN



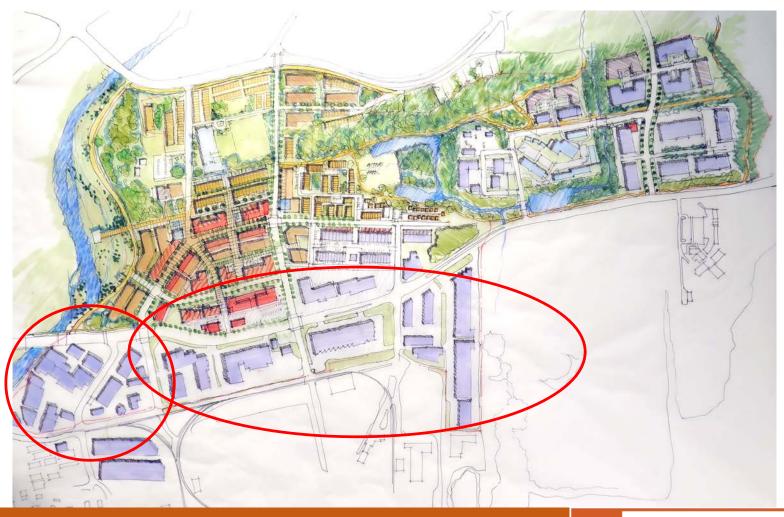
ECO-CLUSTER HOUSING





ECO-CLUSTER HOUSING





INTENSIFYING INDUSTRIAL

MAPLEWOOD
COMMUNITY PLAN



ARTISAN-INDUSTRIAL









ARTISAN-INDUSTRIAL



and it



ING & LAND USE

S & COMMUNITY
CES

IESS, INDUSTRY & USES

INABILITY








LAND USE & ENVIRONMENT

PARKS & RECREATION

URBAN DESIGN & PUBLIC REALM

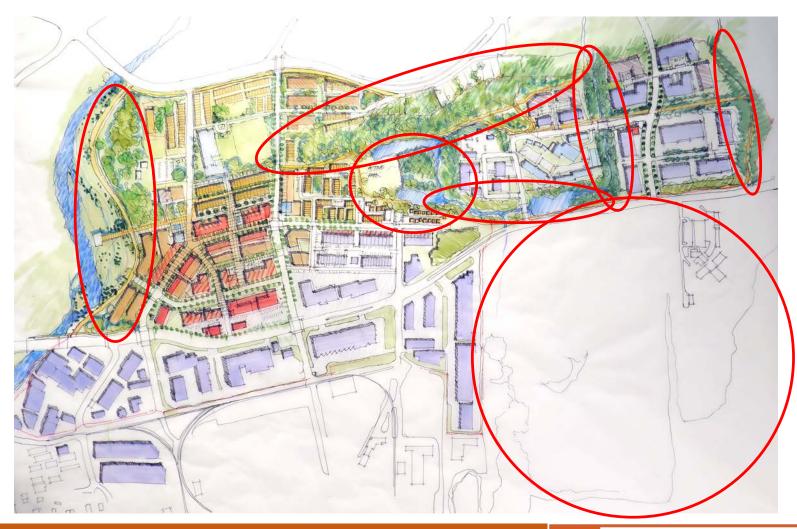
INNOVATIVE MIXED-USE





CONSERVATION





CONSERVATION







ENVIRONMENT





RUNOFF MANAGEMENT





CIVIC PRECINCT

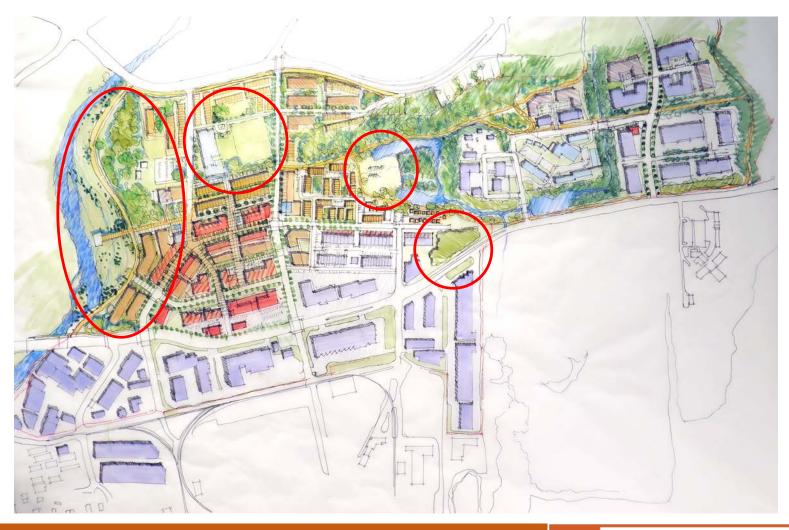






CIVIC PRECINCT





PARKS AND RECREATION



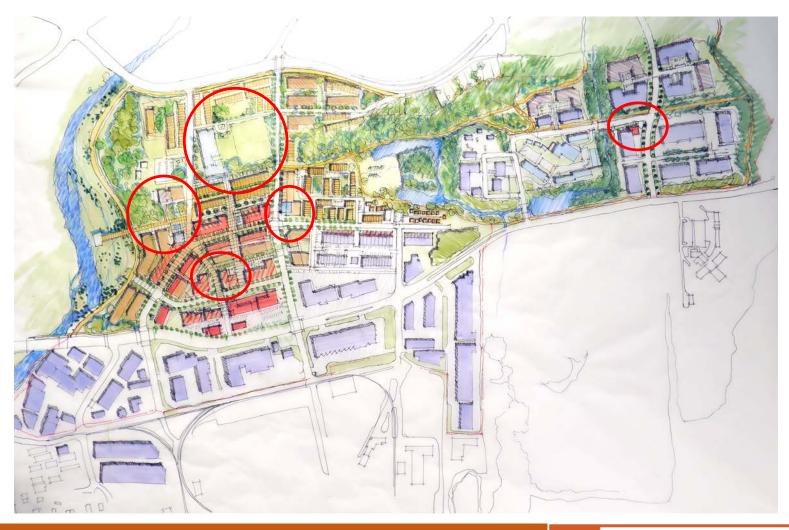






PARKS AND RECREATION





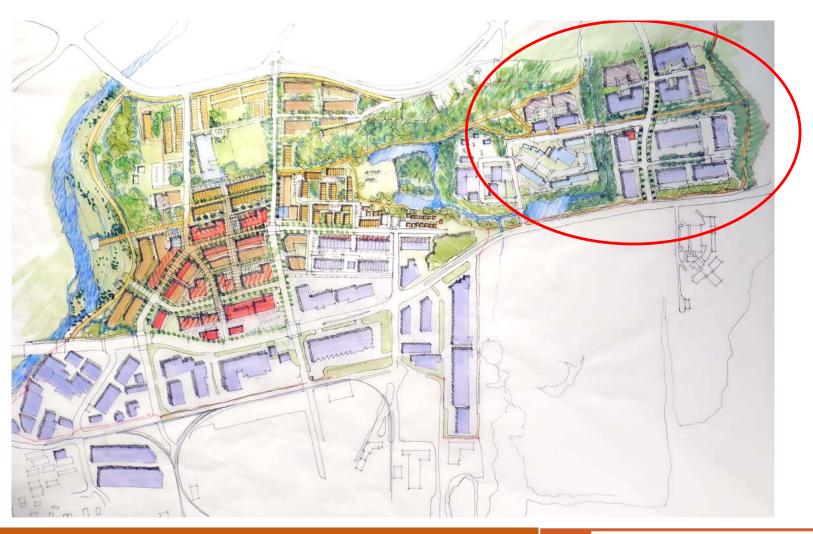
COMMUNITY SERVICES





COMMUNITY SERVICES





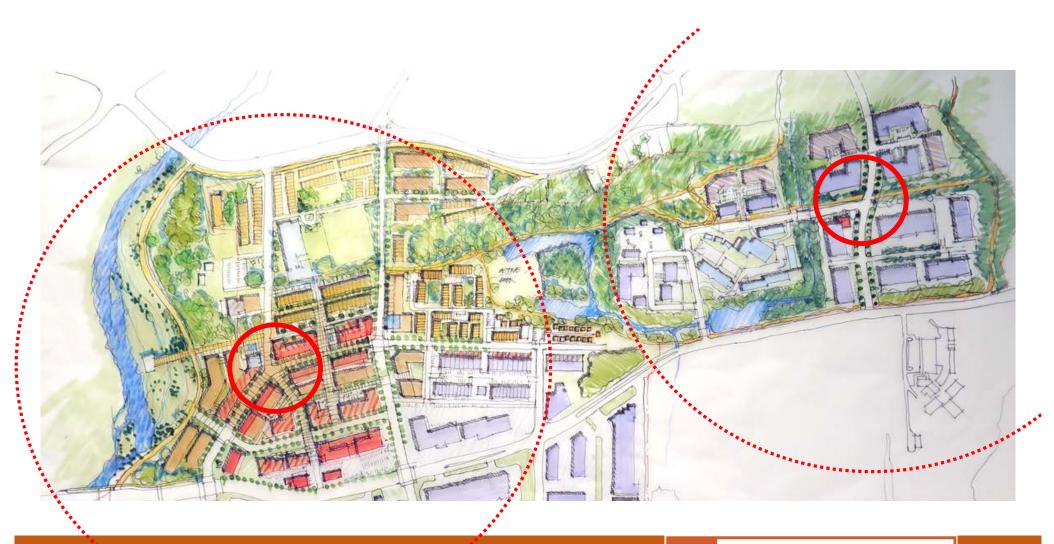
BUSINESS CAMPUS





BUSINESS CAMPUS





LINKING IT UP





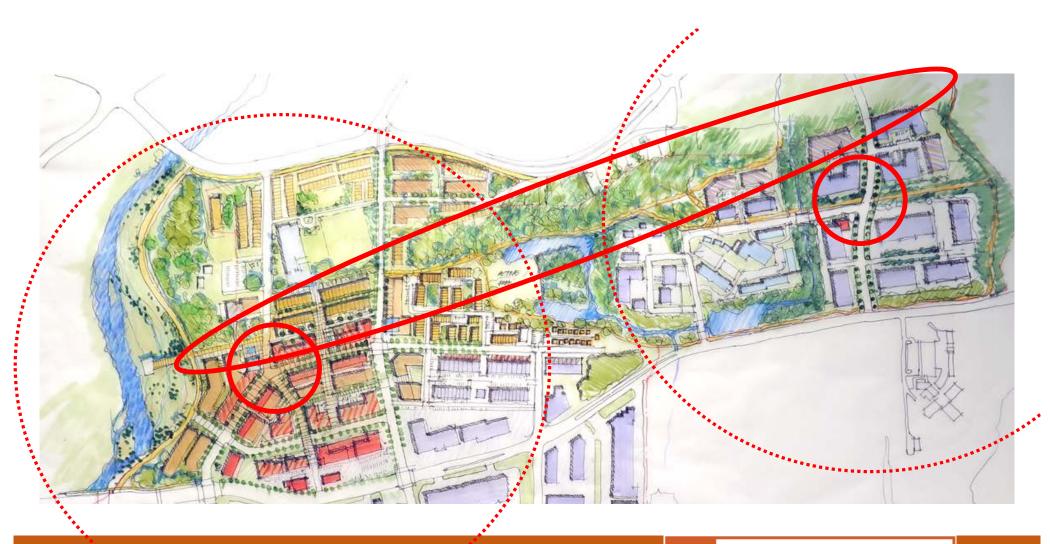
TRANSPORTATION





MOBILITY FOR ALL





LINKING IT UP









GREENWAY

MAPLEWOOD
COMMUNITY PLAN





GREENWAY





THANK YOU



YOUR FEEDBACK

- 1. What do you like about the concept presented?
- 2. What should be changed or improved?
- 3. What's missing additional ideas you'd like to see



